## Project 45 – Survey Trial Location Priority Tool

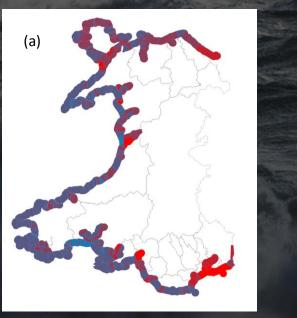
**Overview-** A priority survey tool was developed for locations not on our survey programme. The survey trial location Multi Criteria Decision Analysis (MCDA) tool score's locations based on:

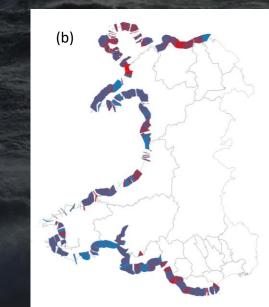
- RBM Score (previous assessment)
- 2. Absence on Survey Programme
- 3. Coastal Works
- 4. Local Authority Requested
- 5. Date last surveyed
  - (Terrestrially accessible being used as a filter)

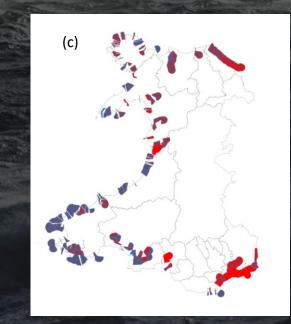
**Aim** – To determine the highest priority survey units which are currently outside of the WCMC survey programme.

**Results** - The WCMC have identified highest priority survey units to survey if additional opportunities arise

Who/Collaboration – Bethan Hurman, Will Russell, Gwyn Nelson.







<u>Figure 1:</u> Maps of MCDA scores for different scenarios with red representing the higher scores, blue representing the lower scores. (a): Overall MCDA scores visualised for all scenarios. (b): MCDA scores for SU's that are terrestrially accessible. (c): MCDA scores for SU's that are not terrestrially accessible.